FARMLAND FOR SALE BUSEY FARM BROKERAGE



CONTACT INFORMATION



ERIC L. ROBERTS, LISTING BROKER 217-351-6555 217-722-1082 eric.roberts@busey.com

STEVE MYERS, MANAGING BROKER: 309-962-2901

busey.com 3002 W. Windsor Rd., Champaign, IL 61822

LISTING PRICE

\$13, 000.00 / A 81.20 +/- Taxable Acres @ \$13,000.00 / A = \$1,055,600.00

busey.com/farmsforsale



LOCATION

Located 3.5 miles Northwest of Hoopeston, IL on the corner of 4300 North and 1300 East Road, 1 mile West of State Highway Rt. 1.

GPS Coordinates: 40.487822, -87.709497

VERMILION COUNTY FSA DATA

Farm # 1647 Tract # 125

Total Acres: 75.82 Cropland Acres: 75.20

Corn Base Acres: 38.50 Soybean Base Acres: 36.70

Farm Program: ARC County for Corn and Beans

Price Loss Coverage (PLC) Yields

Corn Yield: 157.0 Soybean Yield: 48.0

LEASE/POSSESSION

The farm is under a cash rent lease for the 2024 crop year. Please contact the broker for further information regarding the lease.

REAL ESTATE TAX INFORMATION							
Parcel ID #	Acres	2023 Assessed Value	2023 Taxes Payable 2024				
03-04-200-001	81.20	\$40,939.00	\$3,476.46				

LEGAL DESCRIPTION

N $\frac{1}{2}$ of NE $\frac{1}{4}$ of Section 4, T23N, R12W of 2nd P.M. located in the County of Vermilion, and State of Illinois.

FARM PRODUCTION							
	Corn	Soybean					
2023	234.44	X					
2022	Х	66.4					
2021	190.8	X					
2020	Х	69.0					
2019	129.0	49.0					

SOIL TEST RESULTS

2019 pH: 6.3 P: 54.7 K: 396.2

MINERAL RIGHTS

All mineral rights owned by seller, if any, will be transferred to the buyer.

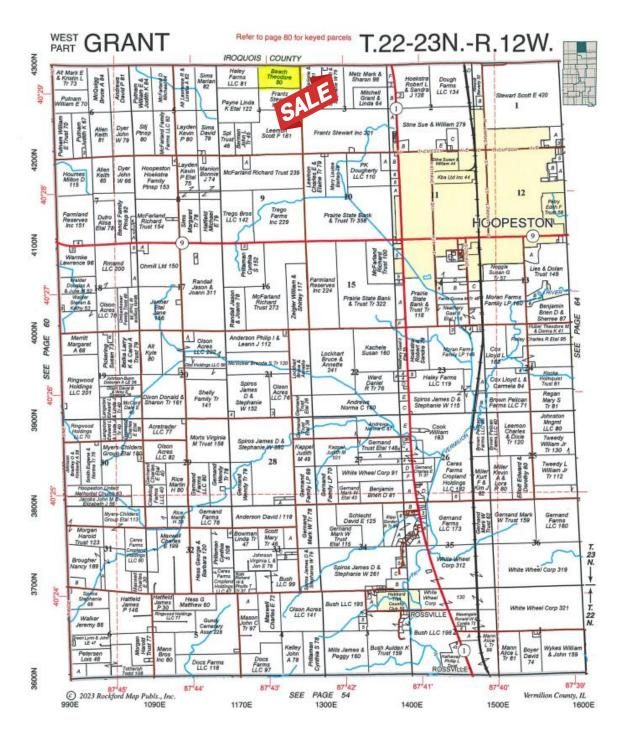
ADDITIONAL INFORMATION

Hedgerow removed December of 2020

ERIC ROBERTS, LISTING BROKER 217-772-1082

eric.roberts@busey.com






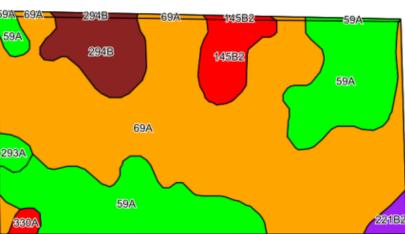
 ${\it Reprinted with permission of Rockford Map Publishers, Inc.}$

ERIC ROBERTS, LISTING BROKER 217-772-1082

Busey FARM BROKERAGE

eric.roberts@busey.com





Soil Code	Soil Description	Acres	Percent of Field	IL State Productivity Index Legend	Corn Bu/A	Soybean Bu/A	Crop Productivity Index for optimum management
69A	Milford Silty Clay Loam	44.95	55.4%		171	57	128
59A	Lisbon Silt Loam	22.62	27.9%		188	59	136
294B	Symerton Silt Loam	5.42	6.7%		177	55	130
145B2	Saybrook Silt Loam	3.81	4.7%		168	54	124
221B2	Parr Silt Loam	0.95	1.2%		151	49	113
293A	Andres Silt Loam	0.90	1.1%		184	59	135
330A	Peotone Silty Clay	0.61	0.8%		164	55	123
69A	Milford Silty Clay Loam	0.56	0.7%		171	57	128
				Weighted Average	176	57.2	130.1

ERIC ROBERTS, LISTING BROKER 217-772-1082

eric.roberts@busey.com



View of Beach Farm looking West in 2023.



ERIC ROBERTS, LISTING BROKER 217-772-1082 *eric.roberts@busey.com*

